

IOT BASED FISHERMAN BORDER ALERT SYSTEM USING GPS AND WSN

D. Shobana¹, V. Preetha², R. Elakiya³, V. Thenmozhi⁴, N. Safiyathul Rifaya⁵

¹Assistant Professor, Department of Electrical and Electronics Engineering, Panimalar Institute of Technology, Chennai ^{2,3,4,5}UG Scholars, Department of Electrical and Electronics Engineering, Panimalar Institute of Technology, Chennai _____***_____

Abstract - The objective of this project is to safe guard the lives of fisherman by using the technology GPS (Global Positioning System) and WSN (Wireless Sensor Network).GPS is used to track the current location of the boat. If the fisherman cross the border, the alarm sound will get generated. The relay circuit will reverse the boat. The WSN technology is to transfer the information between fisherman and IOT (Internet of Things) station.

Kev Words: GPS module, WSN network, Arduino.

1. INTRODUCTION

The coastal area people are purely depend on fishing occupation in the sea. If the fisherman cross the border it should be treated as a serious offence. Due to unawareness about the boundary limits, the fisherman cross the maritime borders .Once they crossed the border, the boats are being captured by the neighborhood countries coastal guards. Under such situation lives of fisherman are in danger. In such cases our border alert system for fisherman will help to over come the project.

Using GPS the current latitude and longitude values can be determined and it compare the current location and predefined latitude and longitude values. This is how we track the location using GPS. ZigBee devices can transmit data over long distances by passing data through a mesh network of intermediate devices to reach more distance. It is best suited for intermittent data transmission from a sensor or input device. ZigBee act as a WSN devices.

2. EXISTING SYSTEM

Wake App: Wake app is a geo located alarm that goes of when the user is about to arrive at the selected destination. Once the user select stop on the map closes the application using the devices GPS.

Bus Snooze: Bus Snooze is a GPS location based alarm clock which will wake the user arrive at the desired location. It uses both GPS and network location which the alarm will go off save location for later use. It can save only two location.

Mobile Location Alarm: Mobile location alarm allows user to edit, delete, update, enable and disable the alarms. This is used to enter new alarm for a particular location.

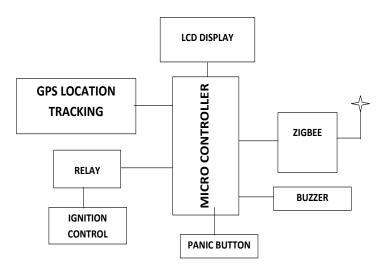
3. PROPOSED SYSTEM

In our proposed system a low cost and easy tracking device for fisherman was designed which uses tracking unit separately and monitoring unit separately. If someone crossing the border the entire fisherman will get the alert about the person who crossed. So other fisherman can rescue them if they wrongly crossed or due to boat failure the crossed. This system provides Indication to both fisherman and coastal guards. It saves the lives of fisherman and alerts the base station to provide help. Thus we can stop the fisherman before the border.

.....

4. BLOCK DIAGRAM

FISHER MAN SIDE:



SERVER SIDE:





e-ISSN: 2395-0056 p-ISSN: 2395-0072

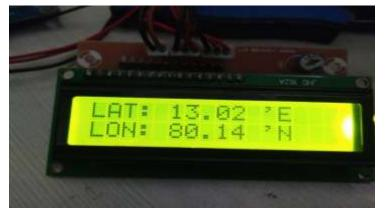
5. DESCRIPTION

5.1 ARDUINO UNO

Arduino is an open source, electronics platform based on easy to use hardware and software. The Arduino Uno is a microcontroller based board .It has 14 digital input/output pins,6 analog inputs, a 16MHz crystal oscillator ,a USB connection, a power jack, ICSP header, and a reset button. The project is based on microcontrollers board designs, produced by using various microcontrollers. The board features serial communication interfaces including Universal Serial Bus(USB) on some models, for loading programs from personal computers. The Arduino project provides an Integrated Development Environment (IDE) based on a programming language.







5.2 GPS MODULE

It is a global navigation satellite system that provides geo location and time information to a GPS receiver anywhere on or near the earth where there is a unobstructed line of sight to four or more GPS satellites. The GPS system does not require the user to transmit any data, and it op0erates independently of any telephonic or internet reception. The GPS system provides critical positioning capabilities to military, civil and commercial users around the world.

GPS satellites continuously transmit their current time and position. A GPS receiver monitors multiple satellites and solves equation to determine the precise position of the receiver and its deviation from true time.

5.3 RELAY BOARD

Relays are simple switches which are operated both electrically and mechanically. The switching mechanism is carried out with the help of electromagnet. The main operation of a relay comes in places where only a low power signal can used to control a circuit. Relays where used extensively in telephone exchanges and early computers to perform logical operation.





5.4 LCD DISPLAY

LCD (Liquid Crystal Display) is the technology used for display the output. All LCD display have same 14 pins (0-13) or 16 pins (0-15). Alphanumeric displays are used in a wide range of applications. It has many sizes. Many multinational companies make their own special kind of LCD'S to be used in their products. If LCD is interfaced with microcontroller it should not exceed 5v of power supply.



5.5 POWER SUPPLY

A Power supply unit converts mains AC to low voltage regulated DC power for the internal components of a computer .There are two types of power supply linear and switched mode. Linear power supply uses a transformer to reduce the voltage.AC adapter are used with electrical devices that requires power but do not contain internal components to derive the required voltage and power from the main power.

5.6 IGNITION CONTROL UNIT

The engine control unit consist of the Random Access Memory(RAM), Read Only Memory (ROM).this unit is used to reverse the motor when it reaches the restricted area. The Electronic Control Unit (ECU) can control almost every operation in an engine. The fuel injector is fitted with a solenoid value which is electromagnetically controlled mechanical valve.

5.5 ZIGBEE

Zigbee is a wireless technology developed as an open global standard to address the unique needs of low cost, lowpower wireless IOT networks. Zigbee communication is specially built for control and sensor networks. The Zigbee WPAN's operates at 868MHz, 902-928MHz and 2.4GHz frequencies. This communication system is less expensive and simpler than the other proprietary short range wireless sensor networks as Bluetooth and wifi.



5.6 BUZZER

A Buzzer or beeper is an audio signaling device .Buzzer is an integrated structure of electronic transducers. Active buzzer 5V rated power can be directly connected to a continuous sound. Typical uses of buzzers and beepers include alarm devices, timers. It generates consistent single tone sound just by applying D.C voltage.

6. CONCLUSION

The alert system which we have developed will provide an effective solution for fishermen problem and prevent them from crossing other country border. This conclusion will save many fishermen lives from crossing the national border. Our project mainly focus on smooth relationship between two countries. Death rate will be decreased and fishermen life time can be increased.

7. FUTRE SCOPE

In future this idea can be enhanced by using smart watches and satellite phone.

8. REFERENCES

[1] Guoqiang Mao, Barıs Fidan and Brian D.O. Anderson, "Wireless sensor network localization techniques", Computer Networks Vol.51, Issue 10, Elsevier, 2007.

[2] Jiuqiang Xu, Wei Liu, Fenggao Lang, Yuanyuan Zhang and Chenglong Wang, "Distance Measurement Model Based on RSSI in WSN", Wireless Sensor Network (SciRes), 2010, Vol. 2.

[3] V.Thayananthan, A. Alzahrani, M.S. Qureshi.(2012)." Analysis of key management and Quantum Cryptography in RFID network"s.S International Journal of Academic Research Part A.

[4] Ndeye Amy Dieng, Maurice Charbit, Claude Chaudet, Laurent Toutain and Tayeb Ben Meriem, "Indoor Localization in Wireless Networks based on a Two-modes Gaussian Mixture Model", IEEE, 2013. International Research Journal of Engineering and Technology (IRJET)e-ISSN: 2395-0056Volume: 06 Issue: 03 | Mar 2019www.irjet.netp-ISSN: 2395-0072

[5] Ndubueze Chuku, Amitangshu Pal and Asis Nasipuri, "An RSSI Based Localization Scheme for Wireless Sensor Networks to Mitigate Shadowing Effects", IEEE, 2013.

[6] Luigi Pomante, Claudia Rinaldi, Marco Santic and Stefano Tennina, "RSSI-based Performance analysis of a lightweight localization forWireless Sensor Networks", IEEE, 2013. 2016 Online International Conference on Green Engineering and Technologies (IC-GET)

[7] Z.Mary Livinsa and Dr.S.Jayashri, "Performance Analysis of Diverse Environment based on RSSI Localization Algorithms in WSNs",Proceedings of 2013 IEEE Conference on Information and Communication Technologies (ICT 2013), IEEE, 2013.

[8] Nordby, K. (2010). Conceptual Designing and Technology:"Short-Range RFID as Design Material". The Oslo School of Architecture and Design, Oslo, Norway: International Journal of Design Vol.4.

[9] Hyunsung Kim, — "RFID Mutual uthentication Protocol based on Synchronized Secret" II International Journal of Security and Its Applications Vol. 7, No. 4, July, 2013

[10] Sadagopan, V.K.; Rajendran, U.; Francis, A.J., "Anti theft control system design using embedded system," Vehicular Electronics and Safety (ICVES), 2011 IEEE International Conference on, 10-12 July 2011.

[11] Iman M. Almomani, Nour Y. Alkhalil, Enas M. Ahmad, Rania M. Jodeh "Ubiquitous GPS Vehicle Tracking and Management System", IEEE Jordan Conference on Applied Electrical Engineering and Computing Technologies (AEECT) 2011.

[12] Hu Jian-ming; Li Jie; Li Guang-Hui, "Automobile Antitheft System Based on GSM and GPS Module," Intelligent Networks and Intelligent Systems (ICINIS), 2012 Fifth International Conference on , 1-3 Nov. 2012.

[13] Fleischer, P.B.; Nelson, A.Y.; Sowah, R.A.; Bremang, A., "Design and development of GPS/GSM based vehicle tracking and alert system for commercial inter-city buses," Adaptive Science & Technology, 2012 IEEE 4th International Conference on, 25-27 Oct. 2012.

[14] El-Medany, W.M.; Alomary, A.; Al-Hakim, R.; Al-Irhayim, S.; Nousif, M., "Implementation of GPRS Based Positioning System Using PIC Microcontroller," Computational Intelligence, Communication Systems and Networks, 2010 Second International Conference on 28-30 July 2010.

[15] Parvez, M.Z, Ahmed, K.Z.; Mahfuz, Q.R.; Rahman, M.S., "A theoretical model of GSM network based vehicle tracking system," Electrical and Computer Engineering (ICECE), 2010 International Conference on , 18-20 Dec. 2010.

[16] Le-Tien, T.; Vu Phung-The, "Routing and Tracking System for Mobile Vehicles in Large Area," Electronic Design, Test and Application, 2010. DELTA'10. Fifth IEEE International Symposium on Jan. 2010.