

# STUDY OF GEOMETRIC FEATURES OF ROAD AND ACCIDENT RATE

Sagar B. Patil<sup>1</sup>, Saniya Attar<sup>2</sup>, Divya Dugani<sup>3</sup>, Tejaswi Desai<sup>4</sup>, Simran Mahabri<sup>5</sup>

<sup>1</sup>Professor, Dept. of Civil Engineering, Sanjay Ghodawat Group of Institutions, Atigre, Maharshtra, India <sup>2,3,4,5</sup>Student, Dept. of Civil Engineering, Sanjay Ghodawat Group of Institutions, Atigre, Maharshtra, India \*\*\*

**Abstract** – The objective of the study of geometric features of road and accident rate wants to find various geometric features of road using post- & pre- analysis approach. It affects geometric features and accident rate. The study is based on traffic volume. Major accidents occurred due to speed, horizontal radius, lack of visibility, super elevation, steep gradient, vertical gradient. A total of 18749 vehicles from 8.00am to 8.00pm on Waghbil road were collected (combined vehicles), for analysis approach. The analysis shows ratio of vehicle count for every 15 mins interval. Manual calculation was the purpose for this investigation. Road & human safety are the major consideration of the project, basic methodology for better understanding. Studying, analysing and determining is the basic approach of this project.

*Keywords*: traffic volume, visibility, super elevation, gradient, horizontal radius.

## **INTRODUCTION**

Basic means of transportation is roadway. It is easily accessible. Accident rates are increasing as population is increasing. There is lack of safety and accident are caused due to human errors and quality/geometry of road, as road factor plays important role in the study. Chances of accident are less where precautions taken are more.

There are various black spots in which probable accidents are occurred .the basic reason to study the geometric feature of road is to minimize the accident rate.the factors which cause the accidents are super elevation, horizontal radius, horizontal alignment, visibility, gradient and speed limits.

While studying this various factors of road in this country the problem could be put forth and by studying every detail one can understand that what type of accidents are occurred to what kind of road

#### 1.1 Objectives

In present work study of traffic volume and provision of safe geometric features plays important for prevention of accident rate. This study deals with achieving following objectives.

1. To study the various geometric factors of road.

2. To study the role of the geometric factors of road on accident rate.

3. To determine accident rate.

4. To determine safe geometric factors of a road to minimize the accident rate.

#### **Geometric features**

#### Horizontal Radius-

The radius is found out from the alignment of the road at the location, the tangents are drawn from centreline of the road and the radius with the tangent is found out .this gives the radius and is measured in meters.

#### Visibility-

Visibility or a sight distance is obtained directly from the software along the road for 10m intervals.it is the distance up to which the driver can safely view the road without any obstacles or it is the distance available to stop the vehicle before crashing into the obstacle on the road.

#### Super elevation-

It is the banking provided on roads to resist the centripetal force on the vehicles while travelling along the curves.

#### Gradient-

Gradient is the rate of rise or fall along the length of the road w.r.t horizontal.it is expressed as 1 in n.(1 in vertical unit to n horizontal unit)

#### Terrain-

Depending on slope of the land terrain is classified as follows.

Terrain classification	Slope of location (%)
Plain	Less than 10
rolling	10-25
mountainous	25-60
steep	Greater than 60

### 2. Analysis and Discussion

Collection of data - we have selected a four different sites considering our required geometric features and the sites are –Waghbil, Borpadle, Joitba., amongst which detail description if Waghbil site is discussed .the collection of data for accident rate of past three years is collected from respective police



International Research Journal of Engineering and Technology (IRJET)

Volume: 06 Issue: 04 | Apr 2019

www.irjet.net

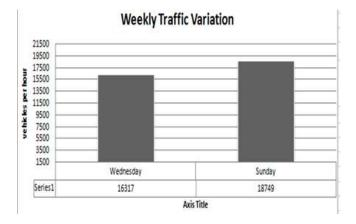
e-ISSN: 2395-0056 p-ISSN: 2395-0072

station. Study of traffic volume on daily basis has been carried out of weekends as well as week day at an interval of 15 mins from 8.am to 8.pm.Heavy traffic is observed in peak hours in morning as well as in evening and low traffic at afternoon .Analysis is done on sheet of traffic volume count survey .provision of speed limit sign.



Fig 1: Site waghbil (Kolhapur ratnagiri highway)

Average Daily Traffic		PCU
DAY	TOTAL	TOTAL
Weekday	16317	15919
Weekend	18743	15417
Total	35066	26998.9
Average	17533	13499.45

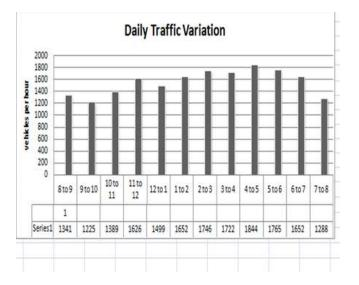


Years	ADT vehicle/day	CSA, msa
2019	20155	25
2020	21666	55
2021	23291	93
2022	25038	138
2023	26916	195
2024	28935	261
2025	31105	342
2026	33438	438

2027	35946	553
2028	38642	689



Max along Traffic	Total
8 to 9	1341
9 to 10	1225
10 to 11	1389
11 to 12	1635
12 to 1	1499
1 to 2	1652
2 to 3	1745
3 to 4	1722
4 to 5	1644
5 to 6	1785
6 to 7	1652
7 to 8	1288
total	18749



Preventive measures for Waghbil road : For this road traffic is high. In order to reduce traffic speed limit signs and diverging signs should be provided. To reduce accident and safe drive, road studs should be provided at the curves.

L



# International Research Journal of Engineering and Technology (IRJET) e-ISSN: 2395-0056

🛅 Volume: 06 Issue: 04 | Apr 2019

www.irjet.net

p-ISSN: 2395-0072

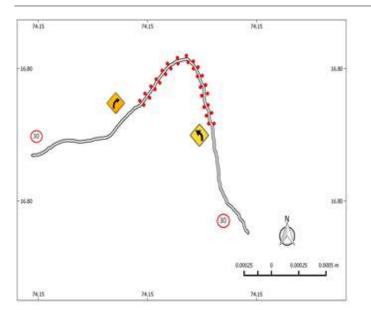


Fig -2 :Preventive measures for Waghbil

# **3. CONCLUSIONS**

In this study, we have studied site of Waghbil for the geometric features of the road as super elevation, horizontal radius, horizontal alignment, visibility, gradient and analysis is done.

Hence, we can conclude that provision of bypass, speed limit signs, diverging signs and road studs should be made for safe driving to reduce accident rate.

# REFERENCES

- 1) R. Archilla and J. Morrall, "Traffic characteristics on two-lane highway downgrades," Transporation Research Part A: Policy and Practice, vol. 30, no. 2, pp. 119-133, 1996.
- 2) C. M. Morris and E. T. Donnell, "passenger car and truck operating speed models on multilane highway with combinations of horizontal curves and steep grades," Journal of Transpotation Engineering, vil. 140, no. 11, Article ID 04014058, 2014.
- 3) S. Labi, Effects Of Geometric Characteristics of Rural Two-Lane Roads on Safety, Technical Report FHWA/IN/JTRP-2005/2, Joint Transportation Research Program,W. Lafayette, IN,USA, 2006.
- 4) K. Bauer and D. Harwood, "Safrty effects of horizontal curve and grade combinations on rural two-lane highway," Transportation Research Record, vol. 2398, pp. 37-49, 2013
- 5) S. Labi, "Efficacies of roadway safety improvements across functional subclasses of rural two-lane highways," Journal of Safety Research, vol. 42, no. 4, pp. 231–239, 2011.
- 6) Y. Hassan and S. M. Easa, "Effect of vertical alignment on drive perception of horizontal curves," Journal of Transportation Engineering, vol. 129, no. 4, pp. 399-407, 2003.

- 7) "Geometric Design Standards for Rural (Non-Urban) Highways," IRC: 73-1980, The Indian Road Congress, New Delhi, 1980.
- 8) Y. Hassan, "Improved design of vertical curves with sight distance profiles," Transportation Research Record, no. 1851, pp. 13-24, 2003.
- 9) Milton et al. "The relationship between geometric factors of highway and accident rate." 1998.