# THE DETECTION OF FOREST FIRES USING MACHINE LEARNING TECHNIQUE

# Dr.C. K. Gomathy<sup>1</sup>, Mr.Majjari Pedda Chandrasekhar<sup>2</sup>, Mr.Kalavakuri Mallikarjun<sup>3</sup>

\*\*\*\_\_\_\_\_

**ABSTRACT:** The wireless sensor network (WSN) has received attention because it is useful for disaster warning. WSN forecasts of natural disasters such as hail, fire, rain, etc. are rare and random. This is an important research topic. The detection of these disasters must be fast and accurate. Because they can cause huge damage and destruction .This article compares different machine learning methods such as SVM, regression, decision tree and neural network. In this document, compared with other machine learning methods, it takes less time to quickly detect forest fires.

Keywords:- Classification, Decision Tree, Regression, SVM, Sensor, Wireless Sensor networks.

## I. INTRODUCTION:

A wireless sensor network (WSN) is an area that uses sensors to monitor certain environmental conditions (such as fire, weather) and send this data to a base station for processing. WSN is composed of data processors (sensors) with limited battery life [1]. WSN has its own design and functions, including limited performance, short distance, low bandwidth and limited computing power. The ideal sensor node is smart, energy-efficient, and capable of collecting data quickly, reliably, and economically. And no special care is needed. Event detection is an important part of most applications that use wireless sensor networks to correctly and effectively discover the physical world. The event is classified as a recurring, abnormal or infrequent event [2]. Certain harsh environments may cause pattern matching and monitoring errors. Event detection is one of the data applications. Surveillance in wireless sensor networks. Semantically process a large amount of sensory data, and only send relevant information to the user. Taking into account the hardware limitations and the nature of the data, event processing is carried out in wireless sensor networks with data transmission. The main purpose of event detection is to establish understanding by processing and extracting data in the physical world captured by sensors and adjusting prior knowledge to correlate it with possible events

## II. LITERATURE SURVEY:

Prediction of Forest Fire using Neural Network based on Extreme Learning Machines (ELM)-In order to prevent forest fires, it is necessary to make predictions to find possible burning areas based on the meteorological conditions received by the sensors, so that people hope to reduce the spread of the fire before it spreads. In order to predict which areas will be affected by forest fires, they are temperature, wind, humidity and rain. The method used in this research is Extreme Learning Machine Neural Network (ELM).

A comparative study of evolutionary statistical methods for uncertainty reduction in forest fire propagation prediction-Predicting the spread of forest fires is a critical moment for mitigating their consequences. Therefore, various calculation tools or simulators have been developed to predict the fire spread, taking into account the scene (terrain, vegetation type, fire location) and the special conditions of the fire spread. The occurrence of fire (vegetation conditions, meteorological conditions) can predict the spread of fire; however, these parameters are usually difficult to measure or measure. After careful estimation, many of these uncertainties are large. This uncertainty leads to a certain degree of error in the prediction results. Therefore, methods must be used to reduce the uncertainty of input parameters.

Applying genetic algorithms to set the optimal combination of forest fire related variables and model forest fire susceptibility based on data mining models. The main purpose of this research is to use genetic algorithms (GA) to obtain the best combination of variables related to forest fires, and to apply data mining techniques to draw forest fire exposure maps. A vector machine (SVM) was used to create a forest fire vulnerability map for Daiyu County in southwestern Jiangxi Province, China. To this end, the historical forest fires and thirteen forestry variables related to fires are analyzed, namely: Height, slope, aspect ratio, curvature, land use, vegetation coverage, heat load index, normalized differential vegetation index, annual average temperature, annual average wind speed, annual average rainfall, distance to river channels and distance to road network. The factorial method is used to classify and weight 13 variables, and multicollinearity analysis is performed to determine the correlation between the variables and determine their appropriateness. Land use, The heat load index, the distance to the river network and the average annual precipitation.

International Research Journal of Engineering and Technology (IRJET)

RJET Volume: 08 Issue: 04 | Apr 2021 www.irjet.net

## III. EXISTING SYSTEM AND DISADVANTAGES:

- Loss of valuable timber resources
- Degradation of the catchment area
- Loss of biodiversity and extinction of plants and animals
- Loss of wildlife habitat and depletion of wildlife
- Loss of natural regeneration and reduction of forest coverage
- Global warming, the loss of carbon sink resources and the increase in the amount of carbon dioxide in the atmosphere.

## IV. PROPOSED SYSTEM AND ADVANTAGES:

- The incidence of forest fires in the country is on the increase and more area is burned each year. The major cause of this failure is the piecemeal approach to the problem.
- Both the national focus and the technical resources required for sustaining a systematic forest fire management programme are lacking in the country.
- Important forest fire management elements like strategic fire centers, coordination among Ministries, funding, human
  resource development, fire research, fire management, and extension programmes are missing.
- Taking into consideration the serious nature of the problem, it is necessary to make some major improvements in the forest fire management strategy for the country
- Prompt detection of fires through a well-coordinated network of observation points, efficient ground patrolling, and communication networks. Remote sensing technology is to be given due importance in fire detection. For successful fire management and administration, a National Fire Danger Rating System (NFDRS) and Fire Forecasting System are to be developed in the country.
- Fast initial attack measures.
- Vigorous follow up action

## V. ALGORITHM TECHNIQUES

A dataset based on collection of parameters acquired from sensor having n instances for which the accuracy has to be maximized.

## MAXIMUM\_SENSOR\_ACCURACY (Level)

- I) Initially all instances and attributes in the model.
- 2) Give appropriated level to class attribute according to 'Level' given

$$Maxlevel_i = i * \frac{MaxClassAttr-MinClassattr}{Level}$$

3) Where Maxleveli is maximum value in that level i.

4) Select the attributes that yield the highest Significance/show highest variability.

5) Divide dataset based on months( eg fire could be likely on unlikely in a specific month)

6) Make regression equation based on attributes selected in step3 for each month.

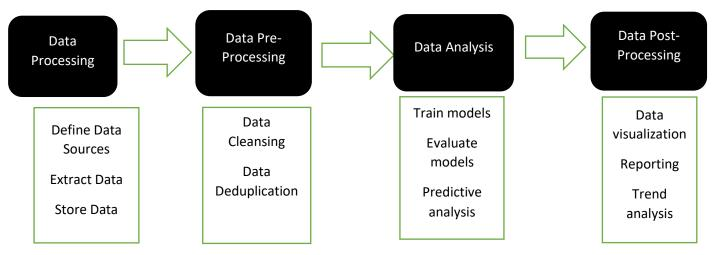
7) Predict the level of fire and raise alarm based on the level of fire. Output: A highly accurate and robust method of detecting fire.

e-ISSN: 2395-0056 p-ISSN: 2395-0072

Output: A highly accurate and robust method of detecting fire.

#### VI. SYSTEM ARCHITECTURE:

Data mining is one of the most significant approaches such as forest fires can be predicated upon their occurrences. Data mining requires real and clean data for making a prediction. If the data set contains many unknown values, then these values must be ignored or imputed before using them in the modelling. The workflow of data mining goes through several steps. These steps are data collection, cleansing, transformation, aggregation, modelling, predictive analysis, visualization and dissemination.



## **Fig 1: Working function system**

The function of the system will be described step by step Collect data about detailed information about the climate. The attribute selection process selects attributes useful for predicting the category of forest fires.

Machine learning models play a major role in the process of evaluation and prediction. Prediction is often done by using the available variables within the data set. Through the available variables within the data set, machine learning models can make predictions for the long term. In this section, linear regression, ridge regression, and lasso regression are presented.

## VII. IMPLEMENTATION AND RESULTS

The working of this system is described in a step by step:

- Dataset collection which contains Climate details.
- Attributes selection process selects the useful attributes for the prediction of Forest fire category.
- After identifying the available data resources, they are further selected, cleaned, made into the desired form.
- Different classification techniques as stated will be applied on preprocessed data to predict the accuracy of forest fire.
- Accuracy measure compares the accuracy of different classifiers.

#### Sample Source Code:

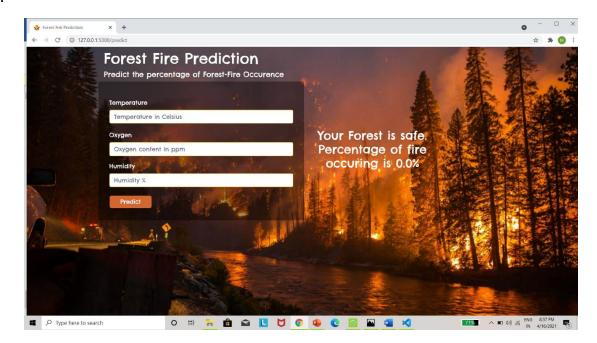
from flask import Flask,request, url\_for, redirect, render\_template import pickle import numpy as np app = Flask(\_\_name\_\_) model=pickle.load(open('model.pkl','rb')) International Research Journal of Engineering and Technology (IRJET)

**RIET** Volume: 08 Issue: 04 | Apr 2021

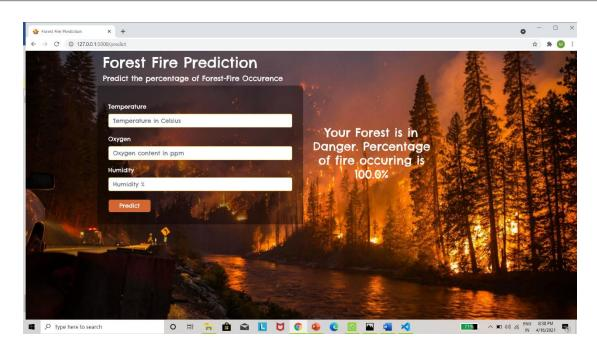
www.irjet.net

@app.route('/') def hello_world():	
return render_template("forest_fire.html")	
<pre>@app.route('/predict',methods=['POST','GET'])</pre>	
def predict():	
int_features=[int(x) for x in request.form.values()] final=[np.array(int_features)]	
print(int_features)	
print(final)	
prediction=model.predict_proba(final)	
output='{0:.{1}f}'.format(prediction[0][1], 2)	
if output>str(0.5):	
return render_template('forest_fire.html',pred='Your Forest is in Danger.\nPercentage of fire occuring	is
{}%'.format(float(output)*100),bhai="danger")	
else:	
return render_template('forest_fire.html',pred='Your Forest is safe.\n Percentage of fire occuring	is
{}%'.format(float(output)*100),bhai="safe")	
ifname == 'main':	
app.run(debug=True)	

#### **OUTPUTS:**







## VIII. CONCLUSION:

In this paper, an algorithm for detection of fire has been proposed by using regression and dividing the datasets according to months. The algorithm achieves low root mean square error and high R-squared. The beauty of the algorithm lies in the way that it can give the result without doing the computation on whole dataset. In future, this approach can be extended by for other disasters as well. Application of certain transformation might also improve the model efficiency.

## IX. REFERENCES:

1. N. Dziengel, G. Wittenburg, and J. Schiller, "Towards distributed event detection in Wireless Sensor Networkss," in Adjunct Proc. of 4th IEEEfACM Intl. Conf. on Distributed Computing in Sensor Systems (DCOSSa:AZ'08), Santorini Island, Greece, 2008.

2. S. Jarupadung, "Distributed event detection and semantic event processing," in The 6th ACM International Conference on Distributed Event- Based Systems (DEBS 2012)(Doctoral Symposium), 2012.

3. Y. Li and L. E. Parker, "Detecting and monitoring time-related abnormal events using a Wireless Sensor Networks and mobile robot," in Intelligent Robots and Systems, 2008. IROS 2008. IEEEfRSJ International Conference on. IEEE, 2008, pp. 3292-3298.

4. P. Radivojac, U. Korad, K. M. Sivalingam, and Z. Obradovic, "Learning from class-imbalanced data in Wireless Sensor Networkss," in Vehicular Technology Conference, 2003. VTC 2003-Fall. 2003 IEEE 58th, vol. 5, IEEE, 2003, pp. 3030-3034.

5. Dr.C K Gomathy, Article: An Effective Innovation Technology In Enhancing Teaching And Learning Of Knowledge Using Ict Methods, International Journal Of Contemporary Research In Computer Science And Technology (Ijcrcst) *E*-Issn: 2395-5325 Volume3, Issue 4, P.No-10-13, April '2017

6.Dr.C K Gomathy, Article: A Semantic Quality of Web Service Information Retrieval Techniques Using Bin Rank, International Journal of Scientific Research in Computer Science Engineering and Information Technology (IJSRCSEIT) Volume 3 | Issue 1 | ISSN : 2456-3307, P.No:1563-1578, February-2018

7.Dr.C K Gomathy, Article: A Web Based Platform Comparison by an Exploratory Experiment Searching For Emergent Platform Properties, IAETSD Journal For Advanced Research In Applied Sciences, Volume 5, Issue 3, P.No-213-220, ISSN NO: 2394-8442,Mar/2018

8.Dr.C K Gomathy, Article: A Study on the Effect of Digital Literacy and information Management, IAETSD Journal For Advanced Research In Applied Sciences, Volume 7 Issue 3, P.No-51-57, ISSN NO: 2279-543X,Mar/2018

9.Dr.C.K.Gomathy, A.V.Sripadh Kaustthub, K.Banuprakash, Article: An Effect of Big Data Analytics on Enhancing Automated Aviation, International Journal Of Contemporary Research In Computer Science And Technology (Ijcrcst) *E*-Issn: 2395-5325 Volume 4, Issue 3, P.No-1-7.March -2018

10.Dr.C K Gomathy, Article: A Semantic Quality of Web Service Information Retrieval Techniques Using Bin Rank A Cloud Monitoring Framework Perform in Web Services, International Journal of Scientific Research in Computer Science Engineering and Information Technology IJSRCSEIT | Volume 3 | Issue 5 | ISSN : 2456-3307,May-2018

11.Dr.C K Gomathy, Article: Supply chain-Impact of importance and Technology in Software Release Management, International Journal of Scientific Research in Computer Science Engineering and Information Technology (IJSRCSEIT) Volume 3 | Issue 6 | ISSN : 2456-3307, P.No:1-4, July-2018

12.Dr.C K Gomathy, Article: A Scheme of ADHOC Communication using Mobile Device Networks, International Journal of Emerging technologies and Innovative Research (JETIR) Volume 5 | Issue 11 | ISSN : 2349-5162, P.No:320-326, Nov-2018

13.Dr.C K Gomathy, Article: A Study on the recent Advancements in Online Surveying , International Journal of Emerging technologies and Innovative Research (JETIR) Volume 5 | Issue 11 | ISSN : 2349-5162, P.No:327-331, Nov-2018

14. Dr.C.K.Gomathy, P.Sarvani Divya jyothsna, M.Srimayi, Article: A study on the Mobile Application Advancements in Anti-Ragging, SSRG International Journal of Computer Science And Engineering (SSRG-IJCSE)-Volume 6 issue 3, March 2019.

15. C.K.Gomathy and Dr.S.Rajalakshmi.(2014),"A Software Quality Metric Performance of Professional Management in Service Oriented Architecture", Proceedings of ICCTET'14, organized by Akshaya College of Engineering, Coimbatore. Archived in IEEE Xplore Digital Library, July 2014,ISBN:978-1-4799-7986-8.

16. C.K. Gomathy, V. Geetha, Venkata Nagendra, Venkata Sai Ram, Article: The Secured Proficient Smart Electronic Voting System, International Journal of Engineering and Advanced Technology (IJEAT) ISSN: 2249 – 8958, Volume-9 Issue-4, April 2020

17. V.Geetha, C.K.Gomathy, P.Manojkumar, N.S.L.S.V.Manohar, Article: The Sentimental Analysis for E-Commerce Application, International Journal of Engineering and Advanced Technology (IJEAT) ISSN: 2249 – 8958, Volume-9 Issue-5, June 2020

18. C K Gomathy,V Geetha,P.S.lavakumar,K.V.Rahul,The Efficient Automatic Water Control Level Management Using Ultrasonic Sensor, International Journal of Computer Applications (0975 – 8887) Volume 176 – No. 39, July 2020

19. V. Geetha, C.K. Gomathy, Maddu Pavan Manikanta Kiran, Gandikota Rajesh, The Implementation of Fleet Monitoring System using Mobile based Software, International Journal of Engineering and Advanced Technology (IJEAT) ISSN: 2249 – 8958, Volume-9 Issue-4, April 2020

20. C K Gomathy, Student Location Tracking Inside College Infrastructure, International Research Journal of Engineering and Technology (IRJET) e-ISSN: 2395-0056 Volume: 07 Issue: 06 | June 2020

#### **AUTHOR'S PROFILE**

1 **Dr.C.K.Gomathy** is Assistant Professor in Computer Science and Engineering at Sri Chandrasekharendra SaraswathiViswa Mahavidyalaya deemed to be university,Enathur,Kanchipuram,India. Her area of interest is Software Engineering,Web Services, Knowledge Management and IOT.

2. **Majjari Pedda Chandrasekhar, s**tudent, B.E. Computer Science and Engineering, Sri Chandrasekharendra SaraswathiViswa Mahavidyalaya deemed to be university,Enathur,Kanchipuram,India.His Area of Interest image processing, Software Engineering.

3.,**Kalavakuri Mallikarjun**, student, B.E. Computer Science and Engineering, Sri Chandrasekharendra SaraswathiViswa Mahavidyalaya deemed to be university,Enathur,Kanchipuram,India Her Area of Interest is image processing, Software Engineering.